MR 45 (4) Sec. 1 - "O.N.I. DAILY SUMMARY" (August 1943)

CONTINUED

August 1943

MR 45 (4) Sec. 1 - "O.N.I. DAILY SUMMARY"

2y SL: JAN 28 1974

DECLASSIFIED Regraded Unclassified

DECLASSIFIED E. O. 12356, Sec. 3.3 or Sec. 3.4 NLR 101 By RT, NARA, Date 4/12 94

### O.N.I. DAILY SUMMARY (Prepared by Op-16-F) 12 AUG 1943

#### DISTRIBUTION:

- 1. Director of Eaval Intelligence
- 2. Public Relations (16-F file copy)
- 3. J.I.C.
- 4. General Board
- 5. Cominch F-25
- 6. Cominch F-20
- 7. Op-16-FP (Situation Room)
- 8. Op-16-P-4
- 9. Op-16-FP (Merchant Shipping only file copy)
- 10. Cominch FX-43 (Merchant Shipping only)
- 11. Op-16-FT (Merchant Shipping only)
- 12. President's Aide (Merchant Shipping only)

#### RED CORPOR

E. O. 11652 Sec. 5(E) and 5(D) et (E) O6D letler, Max. 8, 1973

By SLR

JAN 28 1974







(SQUINCE Submerine Estimate Not Received in Time for Enclosion
in Today's Summery).

ET CARE

E. O. 11652, Sec. 5(E) and 5(D) or (E) Comp larger, May, 3, 1972

By SLR

JAN 28 1974

-1-

Copy No. | Vec 11

#### MILE STA

COMMAYED, August 11, 1456E, (H) - \$1171.

Name at 1850E, Aug. 5 in position 25-21 5, 58-55 E (90 ml. SE of MEDAGASGAR).

C & R states ship sailed in coursy DN-5k from DURBAN on July 29 excepts to ADSN Aug. 2k. (C).

EC. COL

ROLLING CONTROL OF STATE OF ST





DECLASSIFIED E. O. 12356, Sec. 3.3 or Sec. 3.4 NLR 101 By RT, NARA, Date 4/13/94

# COMP No. | of 12

USS MERENENA, August 11, 23351, (N) - \$1200.

25 attached in 37-51 N, Sh-17 W (500 ml. S of GAPE RACE).

KUTCHA

E. O. 11479 S. P. S. V. St. J. S. D. et (E)

By SITE

JAN 2.8 1974

DECLASSIFIED E. O. 12356, Sec. 3.3 or Sec. 3.4 NLR 101 By RT, NARA, Date 4/13 94

COMMATTE, August 11, 1486E, (N) - \$1171.

The S.S. MISHA (Br. Cargo 874 tens) has been strended since July 12 and is a total loss as a marino cosmilty. He position given.

Merliw (Transocean) in English at \$485 PM, august 11, to M. America (Via PGC): MERLIN -- 16 Allied merchantness totalling 75,000 GRT were placed out of action by the German and Italian air force from August 16 to 11 off SECILY. Pive ships of tegether 24,000 GRT were sunk with cortainty or were entirely destroyed.

> This success against Allied transport tempage was achieved with a loss of eight Gormon planes.

BERLIN (TRANSCEAN) IN ENGLISH AT 4:50 PM, AUGUST 11, TO N. MERRICA (Via PCC): MELLE - July is described by German Meral exports as Tome of the blackest months for the British and Borth American Morohent Marine." The Axis destroyed during July, \$25,000 CMT of British and American cargo space.

Thereto must be added \$50,000 ORT which/desaged by bombs or terpodees, some of those desaged ships must be beyond repair; so the total loss of Anglo-American ships in the month of July considerably exceeded 1,000,000 GRT.

BORTH AFRICA (MIS) Jal. 276, August 11, 08378.

S.S. MAPINE COMMUNICE (Br. toker. S722 tome) and French lighter POHOGHIAN designed by fire in ALGIES harbor August 9. FONCONIAN 新四 YCCM 五部 bonched. He camualtics.

B. O. 11652, Sec. S(E) and 5(D) or (E) CSD letter, May, 3, 1972

By SLR

Date\_\_\_JAN 28 1974

DECLASSIFIED E. O. 12356, Sec. 3.3 or Sec. 3.4 **NLR 101** By RT, NARA, Date 4/13/94

Copy 10. " of 15

#### KINGTLAND

OPTEL BE, August 10.

The recent sinkings of supply W-bests, it is estimated, will comes subscrines operating in the CARIBERS and off SCOTE MERICA to shorten their eruless by at least two weeks.

Bets: Refers to W-411 and W-461 suck July 30 in MAY OF RESCAY (Refer commery 4/8).

BEA LOW HE

R. O. 11652 Sec. 8(F) and 8(D) at (B)

By SLR

JAN 28 1974

->-

DECLASSIFIED E. O. 12356, Sec. 3.3 or Sec. 3.4 NLR 101 By RT, NARA, Date 4/13/94

MINT OF BAILY SUMMARY

Total Ships Attached - 0

Total Shipe Sunk - 1

August 12, 1963

ATLANTIC

SMIPS SUM - 0

SKIPS ATTACKED - 0

SUBMARINES ATTACKED - 1

August 11 - 550 ml. S. of MENFOUNDLAND, by surface craft.

SUBMARINES SIGHTED - 0

#### MINCHILLAMBOUS

The Admiralty estimates that the recent sinking of supply U-boats will shorten by at least 2 weeks the cruises of submarines operating in the CARIBBEAN and off SOUTH AMERICA. (OPTEL)

Note: Refers to sinking of U-bill and U-bill in MAY OF BISCAY on July 30.

### SUMMARINE ESTIMATE

Our Atlantic: 11 Sastbound, 7 Sestbound, 19 Patrelling. Total: 37.
All Atlantic: 75. (Yesterday: 75).

MEDITERRA MEAN

(Nothing to report)

#### INDIAN OCEAN

SEIPS SUNK - 1

August 5 - S.S. EFTALIA HARI (Or. Cgo. h.000 T) torpedeed and sunk 90 mi.
E. of MADAGASCAR. Legal convey.

MILL CONTROL

PACIFIC OCEAN O

R. G. 11601; Sec. 5(8) and 5(3) or (E) OSD letter, May, 3, 1972

(Nothing to report) By SLR

Data JAN 28 1974

DECLASSIFIED E. O. 12356, Sec. 3.3 or Sec. 3.4 NLR 101 By RT, NARA, Date 4/13/94

O.N.I. DAILY SUMMARY (Prepared by Op-16-F) 11 AUG 1943

#### DISTRIBUTION:

- 1. Director of Naval Intelligence
- 2. Public Relations (16-F file copy)
- 3. J.I.C.
- General Board
- Cominch F-25
- Cominch F-20
- 7. Op-16-FP (Situation Room)
- 8. Op-16-P-4
- 9. Op-16-FP (Merchant Shipping only file copy)
- 10. Cominch FX-43 (Merchant Shipping only)
- 11. Op-16-FT (Merchant Shipping only)
- 12, President's Aide (Merchant Shipping only)

#### EL CONT

R. O. 11652 Sec. 3(E) and 5(D) or (E) OSD latter, May, 3, 1972

By SLR

JAN 28 1974



## Sopy Bo. Vof 12

#### SUMMARINE ESTIMATE

COLINGE, 10 August 1945, (W) - \$1041.

Possibly 1 patrolling Eastern Sea Frontier N of 35 N, unlocated.

Pessibly 1 patrolling within 300 miles WH of BERMUDA.

I estimated homebound 39 M, 64 M; 28 M, 65 M; 25 M, 69 M, first 2 of which probably demaged.

- 1 unlocated WINDMARD PASSAGE to JAMAICA, possibly sighted 09/1687.
- I unlocated eastern CARIBBEAN.

Possibly I patrolling G ORGETOWN to CAYERIE not recently located.

- 4 estimated homebound 28 N, 58 N; 25 N, 41 N; 26 N, 49 N;
- 1 possibly 2 northbound area 24 M, 59 W from DF 09/2108.

Up to 8 northbound within 200 miles 05 8, 27 W.

- 1 westbound locality 42-30 H, 50 W by DF 09/2348.
- 1 homebound area 39 M, 44 M.

Several within 150 miles 41 H, 40 W from recent DFs.

- 1 probably 2 homebound area 42 N, 34 W from recent DFs.
- 2 southbound area 56 N, 26 N from poor DF 00/1781.

All times "Z".

Other areas quiet.

HU CONT

E. O. 11512 Sec. 3(7) and 5(5) sc (E) GSD latter, they, 1 1972

By SLR

Data\_\_\_JAN 28 1974





# SHIPS ATTACKED

### COMMUNEU, "Aircraft Attacks" Serial A725-13, July 29.

### The following ships were attacked by sireraft during Juno 1943:

June	1,	1015	ANGURA (Br. trevler)	0ff	<b>Testnote</b>	- lio	damage.
July :	22,	1200	FILEY (Re. Traulor 110 tons)	orr	Iceland	- No	denege.
June :	23,	1300	AVON (Rr. trusler)	occ	Iceland	- No	damage.
June :	26,	1800	ALERT (Pr. Fishing Vessel 141 T)	Off	Fares	- I	danage.

BET CALL

R. O. 11402, S. o. S.Yi and S.D. et (E)

Complement, May, 4, 1972

By SLR

Data JAN 28 1974



DECLASSIFIED E. O. 12356, Sec. 3.3 or Sec. 3.4 NLR 101 By RT, NARA, Date 4/13/94

## COPY No. VAL 12

COMPACH, Aug. 10 2229 I, (H) - #8-517.

spattached by USS BORIE on Aug. 8 at 1907 2, in 11-36 M., 35-22 W.,

(S10 ml. NW of AZORES). Evaluation probably sunk.

COMINCH, (B-817), Aug. 10, 2129 Z.


Moving oil slick attached by planes and USS OGFF at 1943 2, August 8 at 11-17 N., 38-10 N., (500 mi. N of AZONES). "Claimed probably sunks"

KU CONT

B. O. 11602 Sec. NE) and ND) = (E)

Cool latter, May, 3, 1972

By SLR Dele JAN 28 1974





DECLASSIFIED E. O. 12356, Sec. 3.3 or Sec. 3.4 NLR 101 By RT, NARA, Date 4/13/94

# SUBLANTING STORTED

CINCONA, AME. M. 1680E, (N) - fo-618.

by A/C in position 45-55 H, 66-20 W (just off SH tip of HOVA SCOTIA).

COMINCE, Aug. 10, 21292, (N) - \$0-817.

SS sighted by A/C at 18842, Aug. 10 in 06-85 S, 22-37 W

(780 ml. N of RECIPE).

KU CAM

B. O. 11652, Sec. 3(E) and 5(D) or (E) OSD letter, May, 3, 1972

By SLR

Data\_\_\_\_JAN 28 1974



DECLASSIFIED E. O. 12356, Sec. 3.3 or Sec. 3.4 NLR 101 By RT, NARA, Date 4/12/94

### Copy Bo. | Vos 18

#### MISCELLANBOUS

CONTROL PE-45, Aug. 10.

Note: Previously reported (manage 8/10) torpodoed and sunk an August 7 at 20 S, 57 E.

NOS ICHLAND (B-778) and (C & 2 vis FX-45), 08/1081.

Isolandio MERKUR (100 tems) such in collision Aug. 2 at 64-09 E.

COMMAYRU (B-620), Aug. 10, 17172.

JCB.W. is British, 72 tons.

Note: Previously reported (summary 7/17) sunk by mine on July 15 (7) in THAMES ESTUARY. Tonnage unknown.

R. G. 11652, Sec. 3(E) and 5(D) or (E) OSD letter, May, 3, 1972

By SLR

JAN 28 1974





BRIEF OF DAILY SURGARY

Total Ships Sunk - 0

August 11, 1963

Total Ships Attacked - 0

ATLANTIO

SHIPS SURE - 0

SHIPS ATTACKED - 0

SUBMARINES ATTACKED - 2 ( 2 probably sunk )

August 8 - 500 ml. NW of AZORES, by USS BORTE. SS probably sunk.

August 8 - "Moving oil mlich", 500 mi. NW of AZORES, by planes and USS GOFF. Claim SS probably sunk.

SUBMARINES SIGHTED - 2

August 10 - Off SW tip of HOVA SCOTIA, by plane.

August 10 - 700 mi. E. of RECIFE, by plane.

SUBMARINE ESTIMATE

Our Atlantic: 10 Eastbound, 5 Westbound, 19 Patrelling. Total: No.
All Atlantic: 75. (Yesterday: 75).

MEDITERRANEAN

(Nothing to report)

INDIAN OCEAN

(Nothing to report)

PACIFIC OCEAN

RECOVER THE

(Mothing to report)


E. G. 11652, Sec. S(F) and 5(D) or (E)


OSD letter, May, 3, 1972

By SLR

Dato\_\_\_\_ JAN 28 1974







O.N.I. DAILY SUMMARY (Prepared by Op-16-F) 10 AUG 1943

#### DISTRIBUTION:

- 1. Director of Naval Intelligence
- 2. Rublic Relations (16-F file copy)
- 3. J.I.C.
- 4. General Board
- 5. Cominch F-25
- 6. Cominch F-20
- 7. Op-16-FP (Situation Room)
- 8. Op-16-P-4
- 9. Op-16-FP (Merchant Shipping only file copy)
- 10. Cominch FX-43 (Merchant Shipping only)
- 11. Op-16-FT (Merchant Shipping only)
- 12.) President's Aide (Merchant Shipping only)

### ECULE D


R. O. 11652 Sec. 8(E) and 8(D) er (E)

COSD letter, May, 3, 1972

By SLR

Date JAN 28 1974





## Sept Bo. V of 12

COLIECE, 9 August 1945, (Y) - \$000.

1 unlocated Eastern Son Frontier estimated between 40 M,
70 W and HATTERAS.

One 38-08 M, 66-12 M, 06/0615, probably designed moving eastward.

Pessibly one patrolling within 360 miles NH of BERMUNA.

S homebound 28 M, 65 W possibly demaged, 25 M, 72 W from attack 06/1716.

One WINDHARD PASSAGE area possibly vicinity MAYASSA ISLAND

from contact 09/0330.

2 unlocated between ARUMA and TRINIDAD.

Possibly one patrolling GEORGETOWN to CATEMER.

4 estimated homebound: 27 M, 40 M; 24 M, 44 M; 24 M, 52 M; 22 M, 55 W.

Several within 200 miles of 30 H, 36 W from recent DFs probably homebound.

About 8 estimated within 200 miles of 06 S, 26 W from NF 68/2127, homehound.

About 5 within 150 miles 41 W, 40 W from recent OFs. 1 was though area 45 W, 47 W from poor DF 00/1808.

1 homebound area 80 M, 47 M.

No fresh information other areas.

All times lebra.

E. C. 111 (1) or (E)

Cond. Lot. May. (1972

By SLR Data JAN 28 1974

-1-

40400

# Copy No. Vef 12

COMMAVEU, August 9, 1734 2, (N) - #969.

S.S. PERMITLE (More Gos belló T) was torpodoed in 07-07 No. 19-68 No.

1300 mi. SN of FREETONN) at 2150 Z, August 6. Life boats sighted by plane

1303 Z, August 7. C & R reports the vessel was sunk, also states the

1302 mi. SN of FREETONN) at 2150 Z, August 6. Life boats sighted by plane

1303 Z, August 7. C & R reports the vessel was sunk, also states the

1303 Z, August 7. C & R reports the vessel was sunk, also states the

COMMAVEU, August 9, 1734 2, (H) - #969.

S.S. THORSHOVDI (Nor. Teler. 9,91th T) is now reported "back broken

probable total loss,"

NOTE: Previously reported (summary 8/6) demaged by explosion at

GIBRALTAR August 4. (C)

C&R (Vis FX-43), August 9.

S.S. DEVUMA (Br. Cgo. hhl9 tons) sunk August 7 at 20 S, 57 E (East of MADAGASCAR).


Note: Previously reported (susmary 8/9) to:pedoed. DM-54.

E. O. 11862 Sec. 8(%) and 5(D) or (E) CSD latter, May, 3, 1972

By SLR

Deto\_ JAN 28 1974





DECLASSIFIED E. O. 12356, Sec. 3.3 or Sec. 3.4 NLR 101 By RT, NARA, Date 4/13/94

# SELPS ATTACKED

BOB DUTCH HARBOX B-TER, August 9, 0718.

10005, AMERICA COLLS W, 160-07 E (80 ml. 5 of EASCHATEA PRESENTA, RUSSIA).

ALOTERS (MIS) Jal. 184, 8/8 (L-5017), 07/19518.

8.5. FORSUM (unlisted) hit during an air raid August 6/7 (might) on BIZERTE. C & R has no information.

OP-16-FT, August 9.

S.S. MINSE (Rome. Cgo. 6150 tons) torpodoed August 1 at 0-15 M, 166-07 E (90 ml. S of KANGHATKA).

RET (232.23

CSD letter, May, 3, 1973 JAN 28 1974

By SLR

Deta\_\_\_\_\_\_

.

# Com No. Ver 12

CONTROL August 9, 20652, (H) - 88-779.

Duriese eraft attacked 35 contact at 17205, August 8 in 25-278,

Surface craft attacked sound contact at 19072, August 7, in 25-11 H,

Surface-braft attached sound contact at 03301, August 9, in 18-35 N, W (60 ml. ME of JAMAICA).

THERP. CALL, 09/1725.

35 attached by adverset at 1136, August 9 at 10-12 No., 37-29 No.,

mi. T. of AZORES). 85 senk, stern first.

E

E. G. 11 at a Sec. 3, 77 and 5 D) or (2) CSD letter, May, 3, 1972

By SLR

JAN 28 1974



DECLASSIFIED E. O. 12356, Sec. 3.3 or Sec. 3.4 NLR 101 By RT, NARA, Date 4/13/94

# SUMARIES SIGHTED

COMMULTSEAFRON, August 10, colo 2, (H) - 1964.

wa-29 pilot reports eighting S5 at 22h0 Z, August 9, in 25-10 No. 80-08 W., (40 mt. SE of MIAMI). Evaluation possible.

COMOULFSEAFRON, August 10, 0035 Z, (N) - #983.

Pla pilot reports sighting 50 Rugust 9, 2150 %, in 23-07 No. 70 Was (250 mi. N. of PORTO RICO). Evaluation possible.

HDO SAN JUAN, August 9, 2115 Z, (N) - #968.

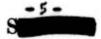
SS sighted in 16 Ho, 65 Ho, (130 mi. SE of PUERTO RICO) at 110 Z. August 9.

Ed Posts

E G. 11652 Sec. NF) and 5(D) - (E) Cell latter, May, 3, 1972

By SLR

JAN 28 1974



DECLASSIFIED E. O. 12356, Sec. 3.3 or Sec. 3.4 **NLR 101** By RT, NARA, Date 4/13/94

## Copy No. Vef 18

GER SHPA, 07/00141,

S.S. HACTHERA (Re. Cgo. 2526 tons) sunk by aircraft, 60

Note: Previously reported (summary 5/5) as unidentified while sunk at 00851, August 6.

COMMATEU, August 9, 17342, (N) - #969.

S.S. FORT LAMOSTEE (Br. Cgo. 7121 tons) caught fire and suck by MCS genfire. Marine casualty. C & R states the vessel sailed onevoy EMS-20 from UK July 4 for GIBRALTAR July 15, emroute ALGIERS.

Position: ALGIERS, harbor. Bate: August 4. Vessel emploded after being towed from harbor. British DD damaged.

25-Willed, 30 impured on DD. 50 missing from merchant vessel.

(Ref. ALGIERS (MIS) Jal. 77, 8/10).

#### OF-16-P-1, August 10.

Total

United States 142 Ships 1,087,840 Grees Tons Great Britain 11 Ships 66,880 Grees Tons

155 Ships

I.S. Comedian figures not yet available.

MERCHANT SHIP CONSTRUCTION (JULY):

#### KILLERY

B. O. 11652, Sec. 3(E) and 5(D) et (E) OSD latter, May, 3, 1972

2,288,480 Grees Tons

By SLR

Date\_\_\_\_JAN\_28 1974



Regraded Unclassified

DECLASSIFIED E. O. 12356, Sec. 3.3 or Sec. 3.4 NLR 101 By RT, NARA, Date 4/12/94 OF PALLY SURGARY

Total Ships sunk - 3 Total Ships attacked - #

August 10, 1943

#### ATLANTIC

#### SRIPS SUNK - 1

August 6 - S.S. FERNHILL (Ner. Ogo. 4,000 T) terpedoed and sunk 300 mi. SW of FREETOWN. OS-52 (U.K. southbound).

#### SRIPS ATTACKED - 0

#### SUBMARINES ATTACKED - 4 (1 sunk)

August 9 - 400 mi. W. of AZORES, by plane. SS sunk. 40 survivors in water.

August 7 - Sound contact 250 mi. N. of HAITI, by surface craft.

August 8 - 250 mi. N. of HAITI, by surface craft.

August 9 - Sound contact 60 mi. E. of JAMAICA, by surface craft.

#### SUBMARINES SIGHTED - 3

Angust 9 - 40 mi. SE of MIANI, by plane.

August 9 - 250 mi. N. of PORTO RICO, by Pan Am Plane.

August 9 - 130 mi. S. of PORTO RICO. No details.

#### MISCELLANGOUS

Ship construction for July:

1,067,340 moss tons 142 ships United States

66,080 gross tons 11 ships Great Britain

> 1,133,420 gross tons 153 ships

> > 图2.0230世史

N.B. Canadian figures not yet available.

#### SUBJARINE ESTIMATE

Our Atlantic: 11 Eastbound, 5 Westbound, 17 Patrolling. Total: 33.

All Atlantic: 75. (Yesterday: 75).

R. O. 11652, Sec. S(E) and 5(D) or (E)

OSD latter, May, 3, 1972 JAN 28 1974

By SLR





E. O. 12356, Sec. 3.3 or Sec. 3.4 **NLR 101** 

By RT, NARA, Date 4/13/94

### MAINS OF DAILY SUMMARY (Cont'd) August 10, 1963

#### ADITE SHEET

#### MIN SUM - 1

August & - 5.5. THORSHOVEN (Nor. Takr. 10,000 T) total less, back broken,
after explesion in GIBRALTAR Herber.

Note: Previously reported demaged by explesion.

#### SHIPS ATTACKED - 1

August 6/7 - 8.5. POSSEE (Not listed) damaged by sircraft in raid on HIZERTS.

#### MARINE CASUALTY - 1

August h - 8.5. FORT LA MONTRE (Br. Cgo. 7,000 T) caught fire in ALGIERS Harber.

Vessel exploded after being towed out of harber. Total Less.

British DD damaged by explosion. Estimated 25 killed and 30 injured from DD. 50 missing from merchant ship.

#### INDIAN OCEAN

#### SHIPS SUNK - 1

August 7 - S.S. WHYUMA (Br. Cgo. 4,500 T) terpedeed and sunk east of MADAGASCAR.

Local convey. NUTS: Reported yesterday as terpedeed.

#### PACIFIC OCEAN

### SHIPS ATTACKED - X

August 1 - S.S. FRIEDRICK ENGELS (Rus. Ogo. 4,000 T) and S.S. MINEY (Ru. Ogo. 6,000T)
terpodeed 90 mi. S. of KAMCHATKA PENIMSULA. Vessels enroute from
U.S. to VLADIVOSTOCK.

B. O. 11652, Sec. S(E) and 5(D) or (E) OED letter, May, 5, 1972

By SLR

DECLASSIFIED E. O. 12356, Sec. 3.3 or Sec. 3.4 NLR 101 By RT, NARA, Date 4/13/94

O.N.I. DAILY SUMMARY (Prepared by Op-16-F)

9 - AUG 1943

#### DISTRIBUTION:

- 1. Director of Naval Intelligence
- 2. Public Relations (16-F file copy)
- 3. J.I.C.
- 4. General Board
- 5. Cominch F-25
- 6. Cominch F-20
- 7. Op-16-FP (Situation Room)
- 8. Op-16-P-4
- 9. Op-16-FP (Merchant Shipping only file copy)
- 10. Cominch FX-43 (Merchant Shipping only)
- 11. Op-16-FT (Merchant Shipping only)
- 12. President's Aide (Merchant Shipping only)

#### ER COARD

B. O. 11652, Sec. 3(F) and 5(D) er (10) OSD latter, May, 3, 1972

By SLR

Data\_ JAN 28 1974

### Copy No. Vof 18 Subsarine estimate

#### COMINON, 8 August 1968, (W) - \$60223.

1 probably moving 2 S7 N, 60 H from NPs OF/1860, OF/1722 and prior attack. Probably damaged.

Possibly 1 area 40 H, 70 H unlocated.

Possibly 1 area 54 M, 68 M from contacts 07/1660 and 08/0020.

1 homebound 25 N, 67 W from attack 07/1454 and DF 07/1641, probably demaged.

2 estimated WINDHARD PASSAGE to JAMATCA.

Possibly 1 ARUBA-CURAÇÃO APOR.

Pessibly 1 patrolling 2 of TRINIDAD.

- 1 unlocated possibly patrolling GEORGETONN to CATENNE.
- 4 homebound areas 20 H, 57 W; 22 H, 54 W; 22 H, 46 H; 25 H, 41 H.
- 1 southbound 16 W, 52 W from poor DF 08/0251.
- 2 estimated area 05 S, 25 W of which 1 probably demaged.
- 1 estimated homebound general area 00 S, 30 H.
- 1 estimated westbound 42 M, 45 H.
- 1 probably homobound vicinity 87-80 M, 60-60 M by DF 08/0018.
- About 6 within 180 miles 59-50 M, 86 W from recent DFs and attacks. Other areas quiet.

E. C. 11 and the second of A(D) on (E)

Condition, 11 of 1 1172

By SLR Data\_IAN 28 1974

-1-

DECLASSIFIED E. O. 12356, Sec. 3.3 or Sec. 3.4 NLR 101 By RT, NARA, Date 4/13/94

Cap 30. 1 16 12

#### WILLIAM SAME

BRISBANE (MIS) Jal. 30, 4/8, August 7, 0830.

A 2500 T British vecsel was bombed by 2 enemy floatplanes 60 mi. M of MILLYMINES (N. coast of AUSTRALIA) at 0600556. Hite secred on engine room. Attempted tow but vessel nemk at 04506.

BELLIANS.

E. C. 11: 1 = SIN and E(D) - (E)

By SLR

ALL JAN 28 1974

---

DECLASSIFIED E. O. 12356, Sec. 3.3 or Sec. 3.4 NLR 101 By RT, NARA, Date 4/13/94

COMMENTEU, August 7, 1541 z, (K) - CHO.

S.S. EMPIRE DARWIN (De. Cgo. 6,765 T) in convey SL-133, attacked by sireraft July 29, in position 14-52 No. 16 We, (340 mie M of CAPE FINISTERNE). The vessel was deneged but arrived ROTHESAY August be R states the vecsel sailed in convey MES-15 from CIBRALTAR July 23, emroute BELFAST. (C)

GINC MED, B-722, August 7, 1984B.

One ship in Convoy GTX-5 torpedced off BOHE at "S680/7" (1).

ALUSIO DURBAN, August 6, 10842, (N) - \$755.

S.S. WILLIAM TELL (unlisted) now at DURBAN as result of torpedoing. & R has no information on this vessel.

FI-30 (Via FI-45), August 7.

S.S. DAYDEA (Br. Cgo. 4419 tons) torpedoed 7 August, approx. 21 S. ST E (E. of MADAGASCAR). C & R states vessel in DE-18.

> RECEIPT E. O. Italy and MED and M(D) or (E)

Regraded Unclassified

DECLASSIFIED E. O. 12356, Sec. 3.3 or Sec. 3.4 **NLR 101** By RT, NARA, Date 4/13/94

## Copy No. | Vof 12 SUBMARINES ATTACKED

COMINCH, August 7, 2200 Z, #B-716.

SS probably sunk by plane at 1925 Z, ugust 3 at 6-35 N., 40-39 W., (600 mi. W. of AZORES). NOTE: Attack previously reported summary 8/4.

COMINCH, August 8, 1810 Z, (N) - #B-743.

Two SSs attacked by aircraft at 1800 Z, August 7, in 39-32 N., 38-21 W., (330 mi. W. of FLORES IS., AZORES). One probably sunk and the other probably damaged. 2 planes shot down (Ref. CTG 21.14, 8/1530).

Liberator attacked SS against gunfire at 11,45 Z, August 7, in 27-55 N., 68-30 W., (260 mi. SW of BERMUDA). Probably damaged.

Surface craft attacked sound contact at 0020 Z, August 8, in 34-27 N., 67-52 W., (210 mi. NW of BERMUDA).

Surface craft attacked submerged SS at 1650 Z, August 7, in 34-20 N., 69-14 W., (250 mi. NW of HEHMUDA). (S)

CESF, August 7, 1817 Z, and 1855 Z, - #B-696.

SS being attacked by A/C at 1641 in 37-38 N., 70-35 W., (230 mi. SE of CAPE MAY).

Plane was hit by AA fire and both engines damaged. Pilot and Co-pilot both wounded. Plane crash landed. Pilot and one of crew picked up by another plane. SS found and attacked with unknown results. (S)

RUCCEN

E O. 11452 Sec. S(E) and 5(D) er (E)

CoD letter, May, 3, 1972

By SLR Date\_JAN 28 1974



Regraded Unclassified

DECLASSIFIED E. O. 12356, Sec. 3.3 or Sec. 3.4 NLR 101 By RT, NARA, Date 4/12/94

# Copy No. Vot 12

5.5. QUILFDANN, August 9, 0214 Z, (N) - #889.

S.S. GULFDANN (U.S. Take, 7,096 T) sighted SS in hi-07 H., 38-07 H., (265 mi. NW of FLORES IS., AZORES). C & R has no recent information on this vessel.

COMGULFSEAFRON, August 7, 1845 Z, (II) - F764.

PANAM pilot reported sighting two SSs, one seach the other coming tower visible on course 120 tree in position 19-h0 No. 7h-30 No. (h0 mi. E. of GTMO BAY) at 16h5 Z, August 7.

COMOULPSEAFRN, August 8, 0100 Z, (N) - #807.

Master of KISMET reports sighting SQ at 0530 Z, August 5 in position 19-11 No., 72-52 No., (180 mi. NW of ARUBA).

COMMULIFSEAFRON, August 8, Ohlo 2, (H) - #823.

Pan American pilot reports sighting SS subserging at 12-45 No. 79-05 No. (180 ml. No. of CRISTOBAL) at 2120 Z, August 7.


RELIGING TO

E. C. 11652, See S(E) and S(D) = (E)

Cold latter, May, 3, 1972

By SL21

Date JAN 28 1974





DECLASSIFIED E. O. 12356, Sec. 3.3 or Sec. 3.4 NLR 101 By RT, NARA, Date 4/13/94

### Gogy Mo. \ of 15

#### MISCHILLANEOUS

RDO HILLSBORG, ORRG., August 7, (N) - #686.

The S.S. GULF CHREN (N.S. tmkr. 6800 toms) is aground at GYDGON ROCK, CATALINA ISLAND, CALIFORNIA. Its fire seem and emgine room are filling up and it requests that tugs be sent.

G & R states ship sailed independently from ESPERITU on July 15 enroute SAN PEDRO, August 10.

COMMANNU, August 7, 15418, (H) - \$748.

S.S. CITY OF CHAN (Br. Cgo. 7525 tons) was in convoy CB-1

Note: Previously reported independently routed when sunk 8/3 off HOZAMBIQUE (refer summary 8/5).

BERLIN (PRESS) IN GERMAN AT 9:30 AM (AUGUST 7) TO EUROPE (VIA FGC):

A final examination of reports received shows that in July German bombers sank in the Atlantic out of an escorted British convoy, seven freighters totalling 75,000 GRT and damaged seven further vessels totalling 49,000 GRT, some of them heavily.

Furthermore, in the course of their attacks on the convoys shot they show down 16 four-engined enemy bombers which were employed as air escorts of the convoys, including two giant flying boats.


#### 

E. O. 11652, Sec. 8(E) and 5(D) or (E)

Cold latter, May, 3, 1972

By SLR Data JAN 28 197





DECLASSIFIED E. O. 12356, Sec. 3.3 or Sec. 3.4 NLR 101 By RT, NARA, Date 4/13/94

#### BRIEF OF DAILY STREAM

Total Ships Sunk - 1

Total Ships Attached - h

August 9, 1963 ATLANTE

## MILES MIKE - 0

#### SHIPS ATTACKED - 1

Saly 29 - 5.5. EMPIRE DARWIN (Br. Ogo. 6,500 T) damaged by aircraft 350 ml. HW of CAPE PINISTERNE, EL-133 (Freetown-U.K.).

#### SUBMARINES ATTACKED - 7 (2 probably mank)

August 7 - Two submarines 550 mi. W. of AZORES, by planes. One probably sunk, one probably damaged. Two planes shot down.

August 3 - 600 rd. 5W of AZORES, by plane. Probably sunk.

August 8 - 250 ml. IN of MEMUDA, by surface craft.

August 8 - Sound contact 200 ml. M of MIRITDA, by curface craft.

August 7 - 250 mi. SE of GAPE MAY, N.J., by Mavy plane. Plane shot down by AA fire. Pilot and Co-pilot wounded.

August 7 - 250 mi. SW of MEMUDA, by plane. 55 fired on plane 85 probably damaged.

#### SUMMARINES SIGHTED - 5

Angust 9 - 500 ml. HW of AZORES, by morehant vecsel.

August 7 - Two submarines off GUANTANAMO, by Pan Am plane.

August 7 - 180 mi. M. of COLOM, by Pan Am plane.

EGUSTE

B. O. 11652, Sec. 3(4) and 4(5) or 02) Caib letter, May, 4 1972 JAN 28 1974

# August 9, 1963 ATLANTIC (Cock\*d)

#### SUBMARDE ESTIMATE

Our Atlantic: 6 Eastbound, 2 Westbound, 18 On Patrol. Total: 26.
All Atlantic: 75. (Yesterday: 75).

#### MEDITERRANE AN

#### SHIPS ATTACKED - 1

August 7 - Unidentified vessel in convoy torpedoed off BONE.

#### INDIAN OCEAN

#### SHIPS ATTACKED - 2

August 7 - S.S. UNIVUMA (Br. Cgo. 4,500 T) torpedoed east of MADAGASCAR.

Local convey.

August - - S.S. WILLIAM TELL (Not listed) terpedeed off DURBAN. No details.

#### PACIFIC OCE AN

#### SHIPS SUNK - 1

August 6 - A British vessel (2,500 T) was sunk by aircraft off N. coast of AUSTRALIA.

RELUXIN

E G. 11672 Sec. S(E) and 5(D) or (2)

OND latter, May, 5, 1971

By SLR

Date

JAN 28 1974

DECLASSIFIED E. O. 12356, Sec. 3.3 or Sec. 3.4 NLR 101 By RT, NARA, Date 4/12/94

O.N.I. DAILY SUMMARY (Prepared by Op-16-F)

7 - AUG 1943

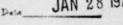
#### DISTRIBUTION:

- 1. Director of Naval Intelligence
- 2. Public Relations (16-F file copy)
- J.I.C.
- General Board
- 5. Cominch F-25
- 6. Cominch F-20
- Op-16-FP (Situation Room)
- 8. Op-16-P-4
- 9. Op-16-FP (Merchant Shipping only file copy)
- 10. Cominch FX-43 (Merchant Shipping only)
- 11. Op-16-FT (Merchant Shipping only)
- 12, President's Aide (Merchant Shipping only)

#### RECULTING.

B & 11652 Sec. 8(E) and 8(D) or (E) OSD letter, May, 3, 1973 AN 28 1974

By SLR



## 0007 No. | 762 18

#### STREAMING RETURNIES

#### CONTROL, 6 August 1945, (N) - \$60150.

- Probably 1 87-88 H, 74-25 H, 06/1986.
- /1 unlocated possibly patrolling within 500 miles I of
- Peesibly 1 patrolling within 300 miles SW of BERNUDA, not recently located.
- 1 homebound area 25 H, 75 H.
- VI estimated patrolling WINDWARD PASSAGE or to northward.
- 1 near 18-80 M, 76-15 W by DFs 07/0187 and 06/0156.
- ARUBA-CURACAO a rea-
- 1, 13-20 H, 65-08 H, 08/0045.
- 1 patrolling in area E of TRIBIDAD.
- S homebound: 20 N, 45 W; 17 N, 50 W from poor DF 05/2251.
- 2 estimated patrolling within 400 miles of coast between GEORGETOWN and CATRINE.
- 2, 09-08 S, 26-15 W OS/1000 and from numerous recent DFs probably moving E or NE.
- 1 estimated patrolling within 400 miles SE of BAHIA.
- 1 unlocated possibly patrolling coastal area between MATAL
  - and TAMANDARE or to sastuard.
- About 4 estimated within 150 miles of 42 N, 34-30 W from mamerous recent DFs.
- √1 locality 58-15 M, S7-50 W by DFs 05/2550 and 05/2550.
- About 5 estimated within 200 miles 41 He 30 Me moving W or SW.

-1 - B G 11953, Sec. 5(E) and 5(D) or (E)

OGD letter, Muy, 5, 1871 By SLR Date

JAN 28 1974

## Sepy 30. 1 of 12

#### SUMMARIES ESTIMATE

### CONTECH, 6 August 1945, (X) - #86180.

- Several homebound locality 22 M, 28-40 N by DF 06/0880.
- 1 honebound area 29 M, 34 M.
- Pessibly 1 patrolling off RETEJAVIE.
- ✓ 1 unlocated Camadian Constal area possibly patrolling within

200 miles of HALIPAX.

#### **医**国 1279年1

B. O. 11552, Sec. S(E) and b(D) or (B) CSD latter, May, 3, 1872

By SLR

JAN 28 1974



DECLASSIFIED E. O. 12356, Sec. 3.3 or Sec. 3.4 NLR 101 By RT, NARA, Date 4/13/94

### Copy Boy Vot 11

COMMATEU, August 6, 1617 Z, (H) - #39158,

MANUFALTRIT (Du. Ogo. 8,457 T) now reported sunk August &.

HOTE: Previously reported (summary 8/3) tempedoed August 1 at 25-06 8.,

Ja-lk E., (100 ml/ E. of LOURENCO MARQUES) curouste MEIRA to DURBAN.

Independent.


MILL WAT

B Q 11652 Sec. 8(E) and 8(D) or (B)

OSD letter, May, 3, 1972

By SILR

Date JAN 28 1974



SIFIED Regraded Unclassified 56, Sec. 3.3 or Sec. 3.4

#### SURSARINES ATTACKED

CONTENCH, August 6, 2055 Z, (N) - #39160.

SS attacked by PHM at 00h5 Z, August 6 in 12-20 H., 65-08 W., (250 wd. NW of TRINIDAD). (8)

USS WALKER, 07/1020.

Submarine sighted at 1020 Z, August 7 at 12-53 No., 64-45 No., (250 mi. NW of TRIBIDAD) SS souttled. Survivors in water.

MORTH AFRICA JHL. 357, 8/6.

A surfaced U-boat was attacked August 5 by 3 P-LO's escorting B-25's off SW tip of SARUNIA. Comming tower hit. "Terrific" explosion.

Smoke and flares. After listing 20° to starboard, U-boat subverging with stern in air. Yellow and green form and oil observed.

B. O. 115, 2, 3, 3, 1972

By SLR Deta\_ JAN





COMINCH, August 6, 2055 I, (N) - /39259.

55 sighted by plane at 2000 I, August 6 in 09-06 S., 26-25 W., (ShO mi. E. of MMIPS).

SS sighted by RAF Hospion at 17h2 I, August 5 in 61-89 R., 18-60 W., (120 mi. S. of RUNIAND). (5)

COMCARIBSEAFRON, August 6, 20th 2, (H) - #39156.

88 mighted in position 17-25 No. 67-50 No. (60 mi. 88 of PURRIO RICO) at 1965 Z, August 6.

EDC, August 7, (MIS) - #39162.

Perisonne mighted by B-85 at 2165 I, August 6 in 33-27 No. 76-66 No. (60 mi. E. of WILMINGTON, N.C.). (8)

E. O. 111. . . . . . . . . . . . . . . (M)

GED below, May, J. 1971

by SILE

Data\_\_\_ JAN 28 1974







BERLIN, August 6, (APC) - #39216.

THE GERMAN PRIDAY COMMUNIQUE.

German U-boats in tough fighting against enemy supply traffic sank six ships aggregating k3,000 tons out of strongly protected convoys or singly sailing wassel and damaged two other by direct torpado hits.

Op-16-P-1, August 7, 0800 Z.

CORRECTIONS

Only 1 submarine and not 2 was sunk August 3, 300 mi. SE of (RECIFE (refer Summary 8/6).

Erroneous.

E 0. 11

By SILR

Date JAN 28 1974

SECRE



SECRET

DECLASSIFIED E. O. 12356, Sec. 3.3 or Sec. 3.4 NLR 101 By RT, NARA, Date 4/13/94

#### BRIEF OF DAILY SUMPARY

Total Ships Sunk - 1

August 7, 1943

Total Ships Attached - 0

ATLANTIO

SELIPS SUNK - 0

SHIPS ATTACKED - 0

SUBMARINES ATTACKED - 2 (1 sunk)

August 6, - 250 ml. M of TRIMIDAD, by Mavy plane.

August 7 - 250 ml. IN of TRINIDAD, by USS WALKER (DD). Survivers in water.

Bub scuttled.

SUBMARINE SIGHTED - 4

August 5 - 120 mi. S. of IDELAND, by MAF.

August 6 - 60 mi. E. of WILHINGTON, N.C., by Army plane.

August 6 - 60 ml. SW of PORTO RICO. No details.

August 6 - 900 mi. E. of RECIFE, by plane.

SUBMARINE ESTIMATE

Our Atlantic: 5 Eastbound, 1 Westbound, 22 On Patral. Total: 26.
All Atlantic: 75. (Yesterday: 80).

#### MEDITERANEAU

SURMARINES ATTACKED - 1

August 5 - Off SW tip of CARDINIA, by 3 P-LO's essenting D-25's on a bombing mission. Comming tower hit. "Terrific" explosion. Smoke observed U-boat listed 20 degrees to starboard, submerged with stern in air.

Yellew and green foam and oil observed.

INDIAN OCEAN

B. O. 11652, Soc. S(Y) and L(D) or (E) OSD letter, May, 3, 1972

By SLR Da

Data\_JAN 28 1974

SHIPS SUME - 1

August 1 - 8.8. MANUKALINAT (Du. Cgo. 8,500 T) enroute from MEIRA to DURBAN,

terpedeed and sunk 100 mi. E. of LOURENCO MARGUES. Independent.

Hete: Previously reported terpedeed.

PAGIFIE OCCAS (Nothing to report)

SECONT

DECLASSIFIED E. O. 12356, Sec. 3.3 or Sec. 3.4 NLR 101 By RT, NARA, Date 4/13/94

O.N.I. DAILY SUMMARY (Prepared by Op-16-F) 6 - AUG 1943

#### DISTRIBUTION:

- 1. Director of Naval Intelligence
- 2. Public Relations (16-F file copy)
- 3. J.I.C.
- 4. General Board
- 5. Cominch F-25
- 6. Cominch F-20
- 7. Op-16-FP (Situation Room)
- 8. Op-16-P-4
- 9. Op-16-FP (Merchant Shipping only file copy)
- 10. Cominch FX-43 (Merchant Shipping only)
- 11. Op-16-FT (Merchant Shipping only)
- 12. President's Aide (Merchant Shipping only)

BELL COME

B. O. 11652, Sec. 3(F) and 5(D) or (5) OSD letter, May, 3, 1972

By SILR

Date\_\_\_JAN 28 1974

#### Copy No. Vet 18

#### SUBJECT DETDIATE

COMINCH, 5 August 1945, (N) - \$60116.

Two unlocated within 300 miles E to SE of MY approaches.

One estimated homebound general area 28 M, 76 W.

- 1 estimated patrolling # of IMAGUA, possibly sighted at 04/1807.
- I patrolling vicinity MAVASSA ISLAND or to southward.
- Possibly 1 patrolling within 200 miles of GRISTORAL not recently located.
- l unlocated contral or western CARIBBEAN.
- 1 off ARUBA.
- 1 off TRINIDAD.
- 1 homebound E of MARTINIQUE from DF 05/0529.
- All times Zebra.
- 5 estimated patrolling within 400 siles of coast between GRONGSTOWN and CATEMOR.
- 1 homebound area 17 N, 50 N from poor D/F 05/0523.

Possibly 1 patrolling MATAL to TANAHDARE.

- I estimated patrolling within 200 miles 07 8, 35 %.
- l unlocated possible patrolling within 300 miles SW of BERMUNA.

Other areas quiet.

E. O. 1157 ( New No. ) and No. ) ar (E) OSD letter, May, 3, 1972

By SLR

Data\_\_\_JAN 28 1974



DECLASSIFIED E. O. 12356, Sec. 3.3 or Sec. 3.4 NLR 101 By RT, NARA, Date 4/13/94

Copy Boo Vef 12

COMMENTED, August 5, 1619 Z, (H) - #39122.

11

S.S. EMPINE LAKE (Br. Ogo. 2,852 T) was torpedoed and suck July 15, 250 mi. from MADAGASCAR, C & R states the vessel sailed in convey DE-51 from DURBAN July 8 emroute ADEN July 30.

The Egyptism PATRIA (38 tons) was boubed and sunk April 6, mer GAZA, PALESTINE. (C)

OSD letter, May, 1, 1472

By SLR Date JAN 28 1974





DECLASSIFIED E. O. 12356, Sec. 3.3 or Sec. 3.4 NLR 101 By RT, NARA, Date 4/13/94

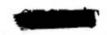


COMMAYEU, August 5, 1619 I.

S.S. STANDON (No. Ogn. S.076 T), S.S. THORSHOYDI (No. Takr. 9,65), T)
and S.S. HARISON GRAY OTTH (U.S. Ogn. 7,276 T) were dumand by underwater
explorations August & at approx. 0235 Z, while at anchor in GIBRALTAR.
Veccals now boothed.

OSD latter, May, 3, 1973AN-28 1974





## Outy Box 1/ec 32

#### SUBMARTIME ATTACKED

AF ANTI-68 COMD., No.Y., August 5, (M) - #39230.

SS attached by RAF on August & in &5 No. 10 W., (120 ml. HW of

CAPE PINISTEREN

35 sunk by RAF August & in 61 No, 15 No, (170 mi. 58 of ICELAND). (5)

COMINCE, August 5, 2120 Z, (N) - #39128.

Sound contact attacked by SC-1299 at 0320 Z, August h in 32-h2 N., 78-18 N., (90 ml. E. of CHARLESTON).

Sound contact estached by USS WINSLOW at 0830 Z, August 5 in 10-04 S., 35-01 W., (120 ml. S. of RECIPE). (S)

AF ANTI-68 COMD., N.Y., August 5, (MIS) - #39131.

SS sunk by B-21, plane at 2030Zin August 3 in 09-h0 S., 30-07 W.,

SS comb by USS MOFFETT at approx. 2030 Z, August 3 in 09-40 S., 30-07 W., (320 ml. SE of RECIPE). (5)

E G. 11...


Chi better, May, 3, 13 AN 28 1974

By SILR

Date

JAN 28 1974





#### DENKRIMES STORITED

CONTROL, August 5, 2120 Z, (H) - #39129.

Periscope sighted by K-lh at 1850 Z, ingust 5 in 12-68 No. 69-58 No. (just off CAPE COD).

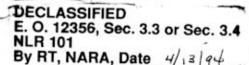
Periscope sighted by plane at 1807 2, August & in 21-0k No. 76-52 No. (50 ml. E. of ANTILIA, CUBA). (8)

RUMAN

R. O. 11852, Sec. S(R) and b(D) er (R) CeD letter, May, 3, 1972 By SLR JAN 28 1974







#### BRIEF OF BAILY SURGARY

Total Ships Sunk - 1

Total Ships Attached - 9

August 6, 19k3

ATLANTIC

SHIPS SUME - 0

SHIPS ATTACKED - 0

SUBMARINES ATTACKED - 6 (3 sunk)

August 4 - 170 mi. SE of ICELAID, by RAF. SS sunk

SS sunt Prisomers taken.

August 4 - In BAY OF BISCAY, by RAF.

August h - Sound centact 90 mi. E. of CHARLESTON, by surface craft.

August 5 - 120 mi. S. of RECIFE, by surface craft.

August 3 - 300 mi. SE of RECIFE, by Army plane. (SS sunk,

August 3 - 300 mi. SE of RECIFE, by USS MOFFETT (DD). (SS sunk.

SUBMARINES SIGHTED - 2

August 5 - Periscope off CAPE COD, by blimp.

August 4 - Periscope North of WINDWARD PASSAGE, by plane.

SUMMARDE ESTIMATE

Our Atlantic: 5 Eastbound, 3 Nestbound, 22 Patrolling. Total: 30.

All Atlantics 80. (Yesterday: 80).

MEDITERRA MEAN

+16

MISCELLANEOUS

Submarine reported yesterday as probably sunk in HEDITERRAMMAN

on August 7 (No details) now reported sunk off TARANTO July 29

by British Submarine.

INDIAN OCE N

E Q. 11552, Sec. 5(1) of 1 5 fb or (E) OSD latter, May, 3, 1977

B) ST.R Date JAN 28 1974

SHIPS SUNK - 1

July 15 - S.S. EMPIRE LAKE (Br. Cgo. 3,000 7) terpedoed and sunk off

(OED) MADAGASCAR. DH-51 (Durben to Aden).

PACIFIC OCEAN (Nothing to report)

DECLASSIFIED E. O. 12356, Sec. 3.3 or Sec. 3.4 NLR 101 By RT, NARA, Date 4/13/94

O.N.I. DAILY SUMMARY (Prepared by Op-16-F) 5 - AUG 1943

#### DISTRIBUTION:

- 1 Director of Naval Intelligence
- Public Relations (16-F file copy)
- 3. J.I.C.
- 4. General Board
- 5. Cominch F-25
- 6. Cominch F-20
- 7. Op-16-FP (Situation Room)
- 8. Op-16-P-4
- 9. Op-16-FP (Merchant Shipping only file copy)
- 10. Cominch FX-43 (Merchant Shipping only)
- 11. Op-16-FT (Merchant Shipping only)
- 12) President's Aide (Merchant Shipping only)

R Q 11652 Sec. S(F) and h(D) of (B) OSD letter, May, 3, 1971

By BLR

JAN 28 1974

DECLASSIFIED E. O. 12356, Sec. 3.3 or Sec. 3.4 By RT, NARA, Date 4/13/94

#### SUMMARINE ESTIMATE

#### COMINCE, & August 1945, (W) - #88075.

1 area ST M. 70 M.

Possibly 1 area 40 M, 71 M.

- 1 homebound 28 H, 78 W from sighting OS/2121.
- 1 WINDWARD PASSAGE.
- 1 between GUANTANANO and MAYASSA.
- 2 unlocated between JAMATCA and PANAMA.
- 1 vicinity of CURACAO.
- 1 vicinity PORLAMAR.
- 1 estimated AMEGADA homebound.
- 1 estimated E of TRIMIDAD.
- 1 GRONGETOWN to PARAMARINO possibly sighted 03/1880.
- 2 locality 12-40 H, 51-802 from DFs 05/2309 and 05/2242.
- 1 estimated patrolling within 200 miles of 10 M, 49 W.
- 1 unlocated BELES to FORTALEZA.
- 1 estimated patrolling off RECIPE.
- 1 area 18 8, 35 W from poor D/F 05/2547.

Several area 58 M, 58 W from recent attacks and DFs.

All other areas quiet. All times "Z".

Possibly 1 51-58 M, 66-50 W by contact 04/0800.

Mil.

B Q 11652, Sec. 5(V) at 1 5(D) or (10) OSD letter, May, 3, 1972

By SIR

Data JAN 28 1974





Car 30 Vet 31

#### SELD'S SURE

COMMAYET, August &, 1726 Z.

S.S. GITT OF ORAX (No. Cgo. 7,383 T) now reported such at 0939 Z, August 3.

Notes Previously reported (seemany 8/h) tempedeed at 22hh Z, August 2 at 13-32 So, hl-22 So, (90 ml. N. of MOZAMBILUE).

COMMANNI, August h. 1726 Z. (N) - 53006.

Relgion truster INSE CERNAISE, 19 tens, blow up presumed by mine August 3, 11:22 Z.

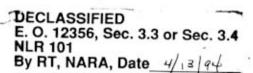
Note: No position given in dispetch. (C)

BULL !

B. C. 11a. L. Se. NY) and 5(2) ★ (元) CSD haller, May, 4, 1977

By SLR

JAN 28 1974



Oct 12

ALGIERS (MIS) JEL. 145, August h, 8920.

S.S. XAMMER ARROW (U.S. Cgo. 8,046 T) desinged by schoo off CAPE BOH.

RUCCENT

E. O. 11652, Sec. S(E) and S(D) or (2) CSD letter, May, 1, 1972

By SLR

Data JAN 28 1974





DECLASSIFIED E. O. 12356, Sec. 3.3 or Sec. 3.4 NLR 101 By RT, NARA, Date 4/13/94

### Copy No. / No. 12

CIF bb, August be 0339.

4

55 attached by plane at 2030 Z, August 3 at 09-27 S., 30 W., (300 ml. SE of RECIPE).

55 attacked by USS MOFFETT same area about 2200 Z, August 3.

ALOIERS (MIS) JML. 145, August he 0920.

by US DD. SS identified as "ARGENTO". (Nef. USS BOOK Oh/0900).
U-boot probably sunk off SANTE MARIA WI LENEA.

by British SS Trooper.

By SILR Data JAN 28 1974

CT

5:20

# SUMMATIME STORY

CINCCRA, August he 1920 Z. (N) - #39082.


Commercial sireraft reported two 58s at 1890 Z, August & (7), in position &7-Cl No, 59-03 No, (&0 mi. S. of CAPE RAY, HE FOUNDLAND). (5)

HOB HERMIDA, August be 1651 Z, (H) - #39078.

Plane sighted SS in position37-12 He, 59-15 He, (360 mi. HE of MERGEDDA). Course 120 at 1630 Z, August he

CSD letter, May, 3, 1977

By SILR Date JAN 28 1974





DECLASSIFIED E. O. 12356, Sec. 3.3 or Sec. 3.4 NLR 101 By RT, NARA, Date 4/13/94

HRIEF OF DAILY SUMMARY

Total Ships sunk - 1

Total Ships attacked - 1

August 5, 19k3

ATLANTE

SHIPS SURK - 0

SRIPS ATTACKED - 0

SUHMARINES ATTACKED - 1

August 3 - 300 ml. SE of RECIFE, by plane and surface craft.

SUBMARINES SIGHTED - 3

August & - Two submarines in CABOT STRAIT, by commercial plane.

August h - 350 mi. HE of HERMUDA, by plane.

SUBMARINE E: TIMATE

Our Atlantic: 7 Eastbound, & Westbound, 22 On Pathel. All Atlantic: 33.

All Atlantic: 80. (Yesterday: 90),

BU Land

MEDITERRANGAN

E. O. 114 2 See S(E) and S(D) or (E)

Otio latter, May, 3, 1972 Deta JAN 28 1974

SHIPS ATTACKED - 1

August - - S.S. YANKEE ARROW (U.S. Cgo. 8,000 T) damaged by mine off CAPE BON.

SUBMARINES ATTACKED - 2 (1 sunk, 1 probably sunk)

August 2-3 - Italian SS "ARCENTO" off PANTELLERIA, by USS BUCK (DD) (Right)

SS sunk. 45 survivors including commanding officer picked up.

August - - In MEDITERRANE 'N unlocated 5S probably sunk. No details.

#### INDIAN OCEAN

SHIPS SUNK - 1

Aug. 2 - S.S. CITY OF ORAH (Br. Cgo. 7,500 T) torpedeed and sunk off MOZAMBIQUE. Ho details, Note: Reported yesterday as torpedoed,

PACIFIC OCEAN (Nothing to report)

DECLASSIFIED E. O. 12356, Sec. 3.3 or Sec. 3.4 **NLR 101** By RT, NARA, Date 4/13/94

O.N.I. DAILY SUMMARY

(Prepared by Op-16-F)

4 - AUG 1943

#### DISTRIBUTION:


- 1. Director of Naval Intelligence
- 2. Public Relations (16-F file copy)
- 3. J.I.C.
- 4. General Board
- 5. Cominch F-25
- 6. Cominch F-20
- 7. Op-16-FP (Situation Room)
- 8. Op-16-P-4
- 9. Op-16-FP (Merchant Shipping only file copy)
- 10. Cominch FX-43 (Merchant Shipping only)
- 11. Op-16-FT (Merchant Shipping only)
- 12) President's Aide (Merchant Shipping only)

#### EQUES!

R. 6, 11652, Sec. 8(R) and 8(D) or (E) OSD latter, May, 1, 1972

By SLR

Date JAN 28 1974



#### GREATIFE ESTIMATE

CONINCE, 5 August 1965, (Y) - #89060.

Possibly one 36-35 H, 71-10 W, 08/8108.

Possibly one area 40 %, 71 %.

One homebound from S FLORIDA STRAITS area 28 H, 78 W.

One WINDHARD PASSAGE to IMAGUA patrolling.

Possibly one off GEANTARAND from attack 05/1887.

Two unlocated between Janaica and Pakana.

One W of CURACAO from contact 05/0245,

One estimated homebound area 16 Y, 65 W.

One vicinity PORLANAR from sightings 02/1705 and 02/2000.

Possibly one vicinity JT-2 from memorous attacks.

One off TRINIDAD.

Several vicinity 12-80 H, 52-20 W by recent IFs and attack 05/0425.

One estimated patrolling within 200 miles 10 N, 49 W.

Possibly one southbound area 11 M, 44 M.

Several unlocated between BELIN and FORTALEZA.

Four estimated patrolling within 400 miles of coast between HATAL and VITORIA with no further indication of U-best activity off MIO.

All other areas quiet. (All time E).

#### ED COST


R O. 11652 Sec. S(E) and S(D) or (E)

OSD latter, May, 3, 1972

Deta JAN 28-1974







# SHIPS STIES

002 leth FLEET, August 3, 1169 Z, (H) - #390140-

The Brantlian Air Force reports the 5.5. BAGE, Brantlian cargo, 8)235 tens, mask in 11-29 8., 36-56 W., (120 ml. ME of BAHIA) at 0030 August 1. 0 & R states vessel sailed RECIFE 7/30 in correy To-2 from BANIA. WITT: Vessel a streggler. (C)

COMMANNU, August 3, 1621 2, (E) - #39066.

The 3.5. USKSIDE, 2,708 ton British collier, was boubed at PALEREE at Ohl3 2, August 1 and is a total losse (C)

COMMATRU, August 3, 1621 2, (Y) - #390hle

The S.S. COREISE GITT, 4,952 ton British cargo, common EXDH-53. was tempedeed and munk in 27-20 S., 52-10 S., (260 ml. SE of MADAGASCAR) at 0630 I, July 29. C & R has no recent information. (C)

MACER

B. O. 11652 Sec. 8(E) and 5(D) or (E) OSD letter, May, i, 1972

By SI.R

Date\_\_\_JAN 28 1974





# DELPS ATTROXED

COMMATEU, August 3, 1621 2, (N) - 139065.


The S.S. CITT OF ORAN, 7,323 ten British cargo, was tempedeed in 13-31 S., bl-12 E., (90 mi. H. of MOZAMBIQUE) at 22th Z, August 2. U & R has no recent information.

**EUTOMAS** 

E. O. 11652, Sec. 8(E) and 8(D) or (E) OSD letter, May, 3, 1972

By SLR

Date\_ JAN 28 1974



DECLASSIFIED E. O. 12356, Sec. 3.3 or Sec. 3.4 NLR 101 By RT, NARA, Date 4/13/94



NOB GTMO, August 3, (W) - #39035.

SS attacked in 19-60 W., 75-07 W., (15 mi. 8. of GUAFTANANO BAY) at 1337 2, August 3.

OMITTON, August 3, 2035 Z, (H) - #39057.

95 on course 120 was attacked at 1025 Z, August 3 by plane in position 09-33 S., 30-37 W., (300 at. Sh. of HECIPE).

SS was attacked by PBH at Oh25 2, August 3 in position 11-33 Na., 54-05 %. (420 mi. E. of TREWIDAD).

SS was attempted by PG-L95 at 0120 Z, August 3 in position 08-17 No. 57-28 W., (120 at. HE of GEORGSTONE, BRITISH OUTLINE). (C)

LONDON (NIS) JHL. 53, 5/4, August 3, 1725 %.

55 sunk Sugust 2 in BAY OF BIEGAY by NAF. Two other submarines attacked (Ref. also OPTEL #255, 5/3).

LONDON (MIS) JML. 80, 8/4, August 3, 1815 B.

56 munk by Liberater August 2 in BAY OF BISCAY. (Also refer London (MIS) Jul. 53, 8/4).

CTO 21.1h, August 3, 2350.

58 attached by plane at 1925 Z, August 3 at 36-25 N., h0-39 F. (550 mi. SW of AZORES).

> OSD letter, May, 3, 1313

By SLR





DECLASSIFIED E. O. 12356, Sec. 3.3 or Sec. 3.4 **NLR 101** By RT, NARA, Date 4/13/94

# COST BAN NET 12

CESF, August 3, 2001 Z, (H) - #390k9.

55 fired at plane at 0102 Z, August 3 in 36-35 No. 71-20 No. (250 mi. E. of HATTERAS). (C)

CONQUEFERFROM, August 3, 2150 Z, (N) - #39060.

No. 19 reports SS sighted in position 26-52 No. 79-67 No. (aff FLORIDA Coast 70 mi. No. of MIANI) at 2121 2, August 3. No evaluation. Surface an air search instituted. Mimp reports no attack made. S5 surfacing when sighted one half mile away apparently cresh dived no attack made. Just comming tower and part of how on surface. S5 course 030. (6)

COMMINCE, August 3, 2035 Z, (H) - #39058.

55 was sighted by Army Tug at 1330 Z, in position 06-15 No. 56-12 W., (100 mi. NW of PARAMARIEO).

36 was sighted by surface craft at 1705 Z, August 2 in position 11-34 M., 65-42 W., (120 mi. NW of TRIMIDAD).

5° sighted by Army Transport Plane at 2039 Z, August 2 in position 11-00 No. 61-50 Top (150mm of TRINDAD).

58 sighted by Manyo wetcher at 2230 Z, August 2, in position 18-20 No. 53-50 No. (just off coast of ME POUNDLAND, approx. 60 Ni. No. 67. JOHNS). (5)

LORDON (MIS) JHL. 53, 8/4, August 3, 1725 Z.


2 submarines sighted in BAY OF BISCAY August 2 by RAF.

B. O. 11652, See S.F. and all) or (E)

OSD letter, May, 3, 1973

By ST.R. Date JAN 28 1974





#### BRIEF OF THE DAYLY STIMARY

Total Ships Sunk - 3

#### August &. 1943

Total Ships Attacked - 1

#### ATLANTIC

SHIPS SURK - 1

August 1 - 5.5. MACE (Bran. Ogo. 5,000 T) torpodoed and sunk 120 ml. HE of MAHIA. Vessel a straggler from Si-6 (Trintded - Robia).

#### SHIPS ATTACKED - 0

#### SUBMAXINES ATTACKED - 9 (2 sunk)

August 2 - & submarines in RAY OF RISCAY, by RAF. The submarines sunk-

August 3 - 590 mi. SW of AZORES, by plane.

August 3 - Off GUANTANANO. No details.

August 3 - 400 mi. E. of TRINIDAD, by Nevy plane.

August 3 - 180 mi. HE of GEORGETOWN, BRITISH GUIANA, by putral craft.

August 3 - 300 mi. SE of RECIFE, by plane.

#### SUMMARINES SIGHTED - 8

August 2 - Two subserines in BAY OF BISCAY, by RAF.

August 2 - Off cest coast of HE FOUNDIAND, by shore watcher.

August 3 - 250 mi. H. of MATTIMAS, by plane, SS fired on plane.

August 3 - Off JUPITER IRLET, FLORIDA, by blimp.

August 2 - Two submarines 120-150 mi. MW of TRIMIDAD, by surface craft and plane.


August 3 - 100 mi. BK of PARAMARISO, by Army Tug.

E. Q. 11 a. h. back 5, 71 and 11 of (20) OSD letter, May, 3, 1372

By SLR

JAN 28 1974





CHORIE



#### RIEF OF THE DAILY SUMMARY (Cont'd)

August 4, 1943

ATLANTIC (Cont'd)

#### SUBJARDE ESTIMATE

Atlantic: 4 Eastbound, 7 Westbound, 27 On Patrol. Total: 36. Our All Atlantic: 90. (Yesterday: 90).

#### MEDITERRANEAN

SHIPS SUNK - 1

August 1 - S.S. USESIDE (Br. Ogo. 2,500 T) sunk by aircraft at PALERMO.

#### THE IAN OCEAN

SHIPS SUNK - 1

July 29 - S.S. COMMISH CITY (Br. Cgo. 5,000 T) torpodoed and sunk 250 mi. SE of MADAGASCAR, Local conway.

SHIPS ATTACKED - 1

August 2 - S.S. CITY OF ORAM (Br. Cgo. 7,000 T) torpedeed in MOZAMBIQUE CHANNEL, No details.

JAN 28 1974





O.N.I. DAILY SUMMARY
(Prepared by Op-16-F)
3 - AUG 1943

#### DISTRIBUTION:

- 1. Director of Naval Intelligence
- 2. Public Relations (16-F file copy)
- 3. J.I.C.
- 4. General Board
- 5. Cominch F-25
- 6. Cominch F-20
- 7. Op-16-FP (Situation Room)
- 8. Op-16-P-4
- 9. Op-16-FP (Merchant Shipping only file copy)
- 10. Cominch FX-43 (Merchant Shipping only)
- 11. Op-16-FT (Merchant Shipping only)

12) President's Aide (Merchant Shipping only)

2 Canaries

Santit


B. O. 11652, Sec. S(8) and 5(D) or (B)

OSD letter, May, 1, 1972

By SIR

JAN 28 1974





#### SUBLANTING ESTIMATE

CONTROL, 2 August 1945, (H) - #88007.

Possibly one S FLORIDA STRAITS or alternatively starting homeword. One SS-09 M, 72-10 M, 02/0080.

1 area 40 M, 69 W from poor D/F 02/0338.

1 W of IMAGUA from attack 08/0610.

Probably 1 vicinity of WAVASSA ISLAND or to southward.

Several unlocated between JAMAICA and PAMAMA.

1 W of CURADAO from sighting 01/0500 and contact 01/2545.

l homebound area 15 N, 68 N.

1 unlocated central CARIBBEAN.

Possibly 1 patrolling within 200 miles 24 H, 67 H.

E off PARAMARIBO from recent attacks.

1 patrelling about 150 miles E of TRINIDAD from recent attacks.

2 general area 11 M, 54 W from recent DFs, probably homebound.

1 vicinity 23-5 from sighting 02/1104.

Several others unlocated between CAYESSE and FURTALEZA.

Possibly 1 moving southward within 200 miles 14 H, 42 H.

1 about 200 miles 2 of RECIPE from Mrs 012350 and 020022.

2 within 180 miles 11 S, 52 W possibly moving HE.

I unlecated possibly patrolling constal areas 8 of SARTOS.

Neveral unlessted possibly patrolling Consdian Constal areas.

Other areas quiet.

MULTER

B. O. 11652, Sec. 3(E) and 5(D) or (E) OSD latter, May, 3, 1972

B+ ST B

Date JAN 28 1974



# Ougy No. of 12

COMMAVEU, August 2, 1526 Z, (H) - #39012.

The 5.3. MANUMALIMAT, Dutch cargo, 8,457 toms, was torpadeed in 25-06 S., 35-14 E., (100 miles ME of LOURENCO MARQUES) on Aug. 1. C & N states vessel smiled BETRA 7/31, due DURBAN S/3. Independent.

ESE of DURBAN at 2115 2, July 30. Arrive: in port. C & R states vessel was in sonvey PA-45, sailed NORGUZ 7/12 for PORT ELIZABETH. (C)

B. O. 11512, Nov. 5, 71 and 1 de (P) O6D letter, May, 3, 1971

By SLR

Data JAN 28 1974







# Ougy No. | of 12

COMINCH, August 2, 2046 Z, (N) - #39016.

Three sound contacts were attached by PO-495 SUPRISE and USS SOMERS about 1315 Z, August 2 in position O6-bh N., 56-21 N., (60 ml. NW of PARAMARISO).

SS was attacked by K-61 (Mliap) at 1656 Z, August 2 in position ho-03 H., 69-59 N., (90 ml. S. of HANTUCKET). (8)

OPTEL 253, August 2.

56 sunk in BAY OF SISCAY by Sunderland August 1.

AMPISUSMARINE COMMAND MY (MIS) JML. 53, 6/2, August 1, 18h8 Z.

On July 31 a submarine was sunk by aircraft from SANTEE (CVE) at 35 Map 35 Was (300 min SN of AZONES.

E. . . . 3

E. O. 1187 \(\sum\_{\text{Sec.}}\) Sec. S(8) and S(D) or (E) O6D letter, May, 3, 1972

By SLR

Date JAN 28 1974





### SUBMARTIES STORTED

CON 4th PLEST, August 2, 1240 I, (N) - #30999.

Many plane sighted perisospe one quarter mile from 300 feet altitude at 110k Z, in position Ol-Ok No, hS-kl No, (eff AMAZON RIVER mouth).

EC. 13.3

B. C. 11652, S. e. S(E) and a D. se (T)

OSD latter, May, 3, 1972

By ST.R.

Date JAN 28 1974

Proper





DECLASSIFIED E. O. 12356, Sec. 3.3 or Sec. 3.4 NLR 101 By RT, NARA, Date 4/13/94

#### MATER OF DAILY SUMMARY

Total Shipe Sunk - 0

August 3, 1943

Total Ships Attacked - 2

ATLANTIC

SHIPS SUNK - 0

SHIPS ATTACKED - 0

#### SUBMARINES ATTACKED - 4 (2 sunk)

August 1 - In MY OF BISCAY, by RAY Sunderland, SS sunk, Survivors picked up. Plane shot dome. 6 of crew rescued.

July 31 - 300 mi. SW of AZORES, by aircraft from USS BARTEE (ACV). (SS sunk.

August 2 - 90 mi. S. of MANTUCKET, by blimp.

August 2 - 60 ml. MW of PARAMARIBO, by surface craft.

#### SUBMARINES SIGHTED - 1

August 2 - Off AMAZON RIVER mouth, by Mavy plane.

#### SUBJARINE ESTIMATE

Our Atlantic: 3 Eastbound, 3 Westbound, 27 On Patrol. Total: 33. All stientic: 90. (Testerday: 90).

#### MEDITERRANGAN

ECC CAN

(Nothing to report)

B. O. 11852, Sec. S(E) and b(D) or (E) OSD letter, May, 3, 1974

By SLR

#### INDIAN OCEAN

#### SHIPS ATTACKED - 2

July 30 - S.S. WILLIAM HILEY (U.S. Cgo. 7,100 T) enroute from PERSIAN CULF TO PORT ELIZABETH, torpedeed 300 mi. L. of DUEBAN. Local convey.

Aug. 1 - S.S. MANGKALIMAT (DU. cgo. 8,500 f) enreute from BEIRA to LOUPENCO MARQUES, torpedeed 100 mi. HE of LOURINGO MARQUES, Independent.

PACIFIC OCEAN - (Nothing to report)

DECLASSIFIED E. O. 12356, Sec. 3.3 or Sec. 3.4 **NLR 101** By RT, NARA, Date 4/13/94

O.M.I. DAILY SUMMARY (Prepared by Op-16-F)

2- AUG 1943

#### DISTRIBUTION:

- 1. Director of Naval Intelligence
- 2. Public Relations (16-F file copy)
- 3. J.I.C.
- 4. General Board
- 5. Cominch F-25
- 6. Cominch F-20
- 7. Op-16-FP (Situation Room)
- 8. Op-16-P-4
- 9. Op-16-FP (Merchant Shipping only file copy)
- 10. Cominch FX-43 (Merchant Shipping only)
- 11. Op-16-FT (Merchant Shipping only)
- 12, President's Aide (Merchant Shipping only)

#### ECT TOWN

R. O. 11552, Sec. 3(E) and 5(D) or (E) OSD letter, May, 3, 1972

By SLR

Date JAN 28 1974

DECLASSIFIED E. O. 12356, Sec. 3.3 or Sec. 3.4 NLR 101 By RT, NARA, Date 4/13/94

### Gepy No. \

#### SUBMARISE ESTIMATE

COMINCH, 1 August 1945, (W) - #88079.

One lecality 88-40 M, 71-40 W by DF S18121.

Possibly one area 40 H, 70 H.

One S FLORIDA STRAITS unlocated.

OMO WINDWARD PASSAGE.

One vicinity MAYASSA.

One unlocated JMMAICA to PANAMA.

Ome 16 M. 60 W from sighting 511455,

Ome H of ARUBA.

One S of AWEGADA.

Ome estimated within 150 miles 26 H, 67 W patrolling.

One vicinity 18-30 N, 58-30 N by NFs 010658 and 010728.

Ome 10-10 M. 57-30 E 010125.

One mear 1080 and 54-80 W by DFs 010600 and 010882.

One GEORGETONE to PARAMARINO.

2 patrolling off AMAZON.

4 estimated southbound areas: 04 M, 44 M; 02 M, 41 M; 17 M. 41 W. and 08 M. 28 W.

One off EXCIPE.

One 11-30 S, 36 W from DF 312240 probably eastbound and another cotinated 11 S. 85 # likewise headed offshere.

One unlocated possibly within 300 miles of SANTOS.

One estimated homebound 42%, 44 %.

2 or 5 westbound within 150 miles 42 M, 51 H from DF 518214.

One 65 H, 26 W from sighting 51/1980.

配工化差别 R & 11652 Sec. S(E) and b(D) or (E)

No fresh information other areas.

OSD letter, May, 3, 1973 JAN 28 1974

r- 1 -

By SLR



DECLASSIFIED E. O. 12356, Sec. 3.3 or Sec. 3.4 **NLR 101** By RT, NARA, Date 4/13/94

Gopy No. Vof 12

ALUSNA RID, August 1, 1700 Z, (N) - #38980.

S.S. FORT CHILCOTIN (Br. Cgs. 7,133 T) was torpodeed and sank immediately in position 15-03 S., 32-35 N., (300 mi. SE of BARI ) at 1859 Z, July 24.

Four erew lest. Remaining erew (52) resound. Attackers identified as
The ten Cerman SS.

C & R states the vessel sailed independently from RIO DE JAMETRO July 19 enroute FREETONN August 3. (C)

Kall Sal

B. G. 11652, Sec. 8(E) and 6(D) ar (I)

C6D letter, May, 3, 1972

By SLR

JAN 28 1974



DECLASSIFIED E. O. 12356, Sec. 3.3 or Sec. 3.4 NLR 101 By RT, NARA, Date 4/13/94

# CONT No. VOC 12

COMINON, July 31, 2135 E, (N) - #38956.

55 attended by PM on July 31 at 0258 2, in 07-58 Ma, 55-58 Ma, (130 mi. N. of PARAMARINO).

2 58°s attacked by plane on July 30 at 1811 I, in Ma-Sh No. 35-07 No. (390 ml. St of ALORES). (5)

USS SCHEES, August 1, 2358 Z, (N) - /38990.

At 2220 Z, August 1 a 85 was attacked at position 06-h0 No, 5h-07 No, (80 ml. ME of PARAMARIEO).

PORT OF SPAIN, July 31, (MIS) - #38957.

SS attached by PBM at 0158 Z, on July 31 in 08-00 No., 45-00 No., (450 mi. NE of CATEMEN). Plane received several hits and pilot was killed. (8)

COMINCH, August 1, 1906 Z, (H) - #30963.

88 attacked at 0125 I, August 1, in position 10-20 N., 57-30 N., (210 mi. E. of TRINIDAD). (8)

OTF ble July 31, 2052 Z, (H) - #38959.

55 attached by USN plane at 1018 Z, July 31 at 23-45 S., \$2-57 W.,

(60 mi. S. of RIO DE JAMEIRO). SS opened fire at 5 miles distance. 6 bosbs

dropped in first attack, 2 bosbs dropped in second attack. SS crippled,

smoking aft comming tower and emitting oil. SS remained on surface at 1250 Z,

Brasilian Hudson dropped 2 bosbs 150 foot short. At 1352 Z, Brasilian Catalina

dropped 2 bosbs short, dropped 2 bosbs in second attack and hit. SS sank in

wortical position, bow up. (0)

B. G. 11532, Sec. S(E) and S(D) or (E)

OSD latter, May, 3.

SIR Date JAN 28 1974

DECLASSIFIED E. O. 12356, Sec. 3.3 or Sec. 3.4 NLR 101 By RT, NARA, Date 4/13/94

# SUBSARDES ATTACKED (Cont\*4)

CTU 02.9.3., August 2, 0530 Z, (N) - #38992.

At 0010 Zone time (OhlO Z) August 2 a 55 was attached at position 20-58 No., 75-19 W., (WINDMARD PASSAGE).

OPTEL 251, July 11.

Two U-boats in DAY OB BISCAY were sunk July 30 by sircraft and essent groups. A third U-boat was attacked and damaged.

#### EE ECOLOR

B & 11662, Sec. 8(E) and 5(D) are (E)

OSD letter, May, 1, 1972

By SLR Data JAN 28 1974



DECLASSIFIED E. O. 12356, Sec. 3.3 or Sec. 3.4 NLR 101 By RT, NARA, Date 4/13/94

## SUMMATING STORTED

COMMASTSHAFRON, July 31, 1554 2, (N) - #38950.

The fishing vessel <u>Osteral</u>, reports sighting 55 in area of 41 H., 66-40 H., (160 ml. 5. of MOVA SCOTIA) at 1553 Z, July 31. Evaluation tentatively probable.

COMINCH, July 31, 2115 %, (N) - #38959.

55 sighted by B-18 on July 31 at 103% Z in 06-13 No. 55-26 Wo.,
(30 miles W of PARAMARIEO). (5)

CONTRCH, August 1, 1906 Z, (N) - /38984.

Transient aircraft mighted SS at 1950 Z, July 31, in position 63-25 N., 25-33 N., (70 mi. N. of REYKJAVIK).

Airline pilot sighted 56 at 1455 %, July 31, in position 15-57 Ho, 68-57 Ho, (170 mi. Sw of PURRYO RICO). (8)


HILL CONTY

E. O. 1163 to the only for and follows: (E) Cond Justice, May, 3, 1972.

By SILR

Date\_\_\_JAN 28 1974





STOCKECLE, SHOPE, August 1, (AP).

The American flying fartress raid on THONOMETH July th destroyed one large submarine, a 5,000 tem tanker, a 1,500 tem cargo ship and two tog-boats, bufly damaged a destroyer, and broke up a banquet of German officers.

STOCKHOLY SALLER, July 29 (State wept. Brief, July 31).

The submerime sating occurred almost simultaneously at various points along the coset, indicating the existence of a secret organization.

Several members of submarine crows in TAVARGER refused the order, "put to sua". In THORIGINARY, a submarine was sunk by the grow's subotage, while in northern NURSAT, damage forced several submarines to harbor for repairs. A number of the grows has been executed. (AFTONTIONINGER).

KUCAL

R O. 11552, Sep. S(E) and S(D) or (E) OSD Later, May, 3, 1972

By SLR

Date JAN 28-1974

SHOPET



DECLASSIFIED E. O. 12356, Sec. 3.3 or Sec. 3.4 NLR 101 By RT, NARA, Date 4/13/94

#### BRIEF OF DAILY SURGARY

fotel Shipe Sunk - 1

Total Shipe Attecked - 0

August 2, 1943

#### ATLANTIC

SHIPS SUMK - 1

July 24 - S.S. PORT CHILDOTIN (Br. Cgo. 7,000 T) enroute from RIO DE JAHEIRO to FREETOWN, torpedoed by German SS and sunk 300 mi. E. of BAHIA. Independent. 52 survivors. 4 lest.

#### SHIPS ATTACKED - 0

#### SUBMARDIES ATTACKED - 11 (3 mink)

July 30 - 3 submarines in BAY OF BISCAY, by sircraft and surface craft. Two supply U-boats sunk (U-bil and U-b61). Survivors picked up.

July 30 - Two submarines 400 mi. SW of AZORES, by planes.

August 2 - In WINDWARD PASSAGE. No details.

August 1 - 200 mi. E. of TRINIDAD. No details.

August 1 - 80 ml. ME of PARAMARIBO. No details.

July 31 - 130 mi. M. of PARAMARIBO, by Mavy plane.

July 31 . 450 mi. HE of CAYENNE, FRENCH GUIANA, by Mavy plane. Plane damaged by submarine. Pilet killed.

July 31 - 60 mi. S. of RIO DE JANEIRO, by USNavy and Brazilian planes.

SS sank, 12 survivors including commanding officer, picked up.

#### SUBMARINES SIGHTED - 4

July 31 - 70 mi. W. of ICELAND, by transient plane.

July 31 - 150 mi. S. of NOVA SCOTIA, by fishing boat. MALTE

July 31 - 150 mi. S. of PORTO RIGO, by Pan An. Plane. B. G. 11472 Sen S(∑) and S(D) → (E)
OSD latter, May, 3, 1972

July 31 - 30 ml. MW of PARAMABIBO, by Army plane. By SIR Date JAN 28 1974

#### MISCELLAMEOUS

Press reports from SWEDEN state that many U-boats crews in NORMAY have refused to put to sea. In TRONDHEIM a submarine is reported sunk by sabotage and several others are reported damaged in additional Norwegian ports.

#### MRIEF OF PAILY SURPLEY (Good 4)

August 2, 1943

#### ATLANTIO

#### SUBMARINES SETUMATED

Our Atlantic: 3 Hestbound, 3 Westbound, 27 On Patrol. Total Atlantic: 33.
All Atlantic: 90. (Testerday: 90).

(Nothing to report)

RECITABLE

R 0. 11652, Sec. 8(E) and 5(D) ac (E) OSD letter, May, 3, 1971

By SLIt

Deta JAN 28 1974





